

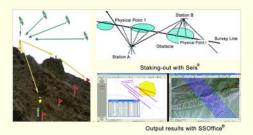
The PAI-Mountain sub-package is an integrated solution for mountain seismic. KLSeis, GeoEast, and VP3 software systems, as well as extra-heavy duty vibrators, truck-mounted and portable rigs, have enabled BGP to enhance its seismic capability operating in mountain areas with varying elevations, and to provide excellent services for many oil companies both at home and abroad.



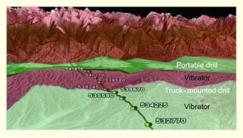









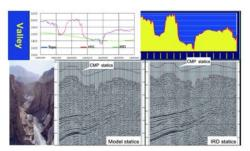
Staking-out based on Seis® and SSOffice®




Multi-type source shooting



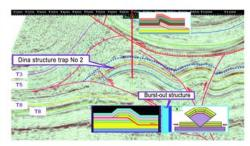
Irregular geometry design



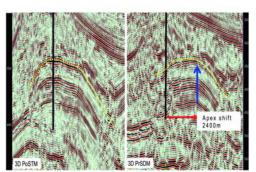
Intermediate reference datum statics




Velocity model for 3D PrSDM



Structure modeling



Undulated topography PrSDM



KL-2 Gas field is the first one discovered in Kuche mountain using PAI-Mountain, a major supplier for the West-East Pipeline Project.