
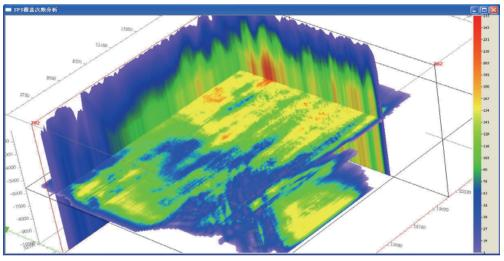
KLSeis Seismic Acquisition Software System

KLSeis is used for 2D/3D survey design and can meet the needs of land, TZ, marine, and VSP operations. It includes bin analysis, geologic modeling, seismic data quality analysis, and static corrections.




TZ acquisition design and pre-planning

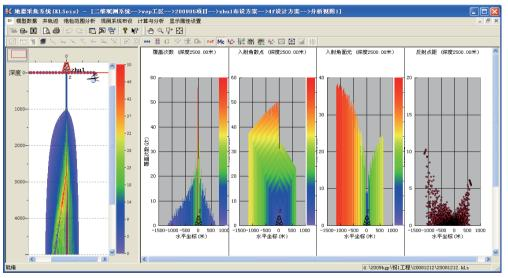
Bin attributes analysis and 3DV



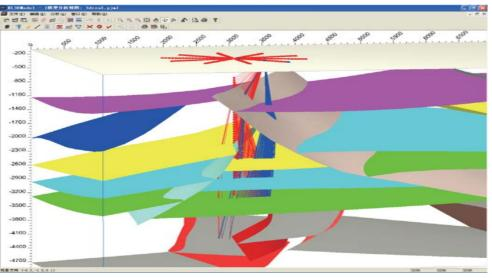




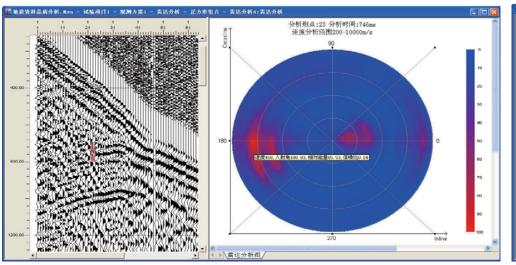
Marine acquisition design and analysis

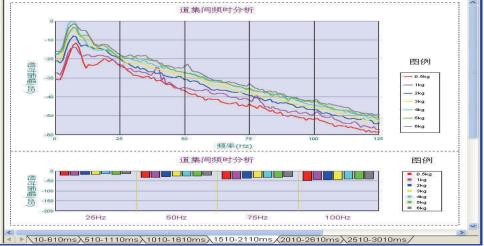


VSP interactive acquisition design and analysis



Ray-tracing for VSP geometry design





Radar analysis Frequency-time analysis